



## Subsidence wetland formation and transition in the coal mining areas with high ground water table

Y.H. Fu, Zhenqi Hu, X.M. Dong, Q.Y. Wang and W.Xiao

Institute of Land Reclamation and Ecological Restoration China University of Mining and Technology, Beijing

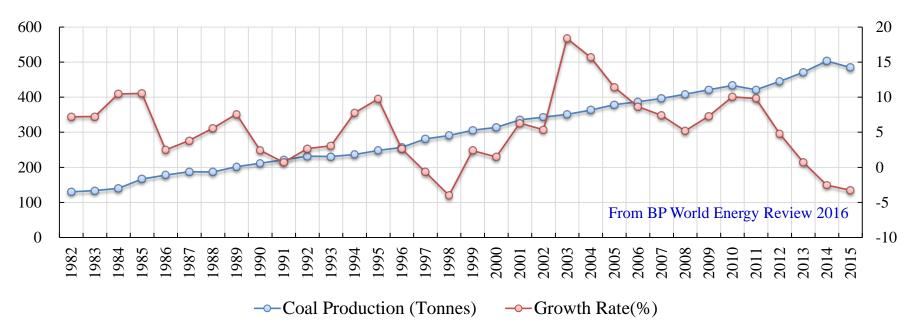




## Underground coal mining in China



#### **Coal production in China**



### **Underground coal mining**

About 90% of coal in China produced by underground coal mining.





## Damaged land due to mining subsidence









longwall mining

•Subsidence: over 1 million hectare of subsided land; 70 thousands ha of land is subsided every year (estimated in 2011)



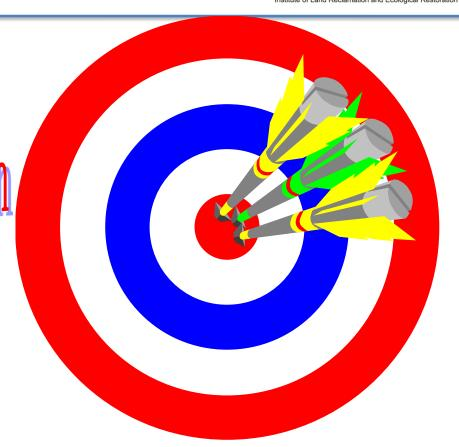










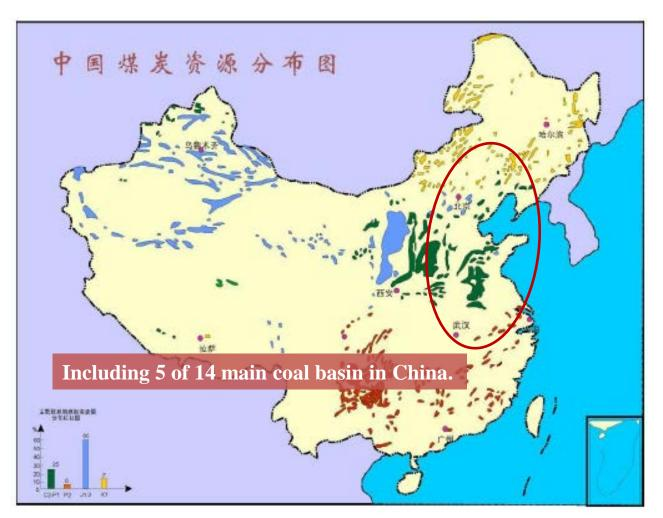


has become an urgent task in China



## Coal mining areas with high ground water table





High ground water table

**Thick Coal Seams** 

Multiple coal seams

Flat terrain

Most of them are "overlap areas"





## Coal mining areas with high ground water table



stitute of Land Reclamation and Ecological Restoration





Underground coal mining











## **Reclaiming subsided land for farmland**









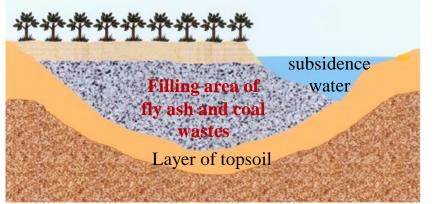




## Reclaiming subsided land for "wetland"




Land reclamation diagram in the coal mining subsidence area



Land Reclamation: restoring disturbed land to a useful state ---- water

Utilization of the water in subsided land is very important!





## Coal mining areas with high ground water table









For better utilizing the water of subsidence land and best practice reclamation of subsided land for wetland

Some basic information needed

- Are they wetland?
- What's the characteristics and changes with time and spatio?
- How to classify the subsidence wetland?
- Transition of the subsidence wetland?





## Subsidence wetland



"Wetlands are areas of marsh, fen, peatland or water, whether natural or artificial, permanent or temporary, with water that is static or flowing, fresh, brackish or salt, including areas of marine water the depth of which at low tide does not exceed six metres."

1971 Convention on Wetlands of International Importance especially as Waterfowl Habitat







They should be included in the wetland system!



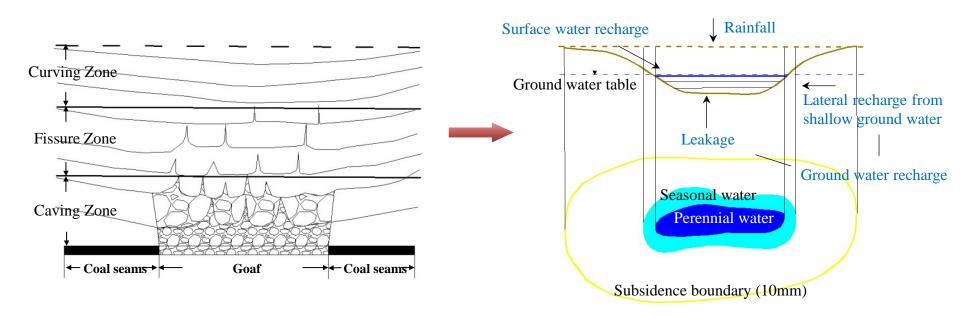


## Formation of subsidence wetland



#### Formation of subsidence basin

#### Waterlogging in the subsidence basin





## Formation of subsidence wetland









Formation of subsidence wetland soil and vegetation -mining and subsidence process









What's next for reclamation? ASMR Joint Conference April 9-13, 2017, Morgantown, WV



## Classification of subsidence wetland



**Subsidence wetland** 

The subsidence wetland could be classified according to the restoration process

**Natural succession** 

Restoration mainly depend on the natural succession process

**Construction wetland** 

Restoration process highly influenced by human interference





## Classification of subsidence wetland



#### **Natural succession**



Subsidence lake





Subsidence fen











## Tangshan South Lake Park 唐山南湖公园



土地复垦与生态重建研究所





















## Huaibei National Mining Park 淮北国家矿山公园













## Classification of subsidence wetland



#### **Construction wetland**







Aquaculture

Recreation/waste water treatment









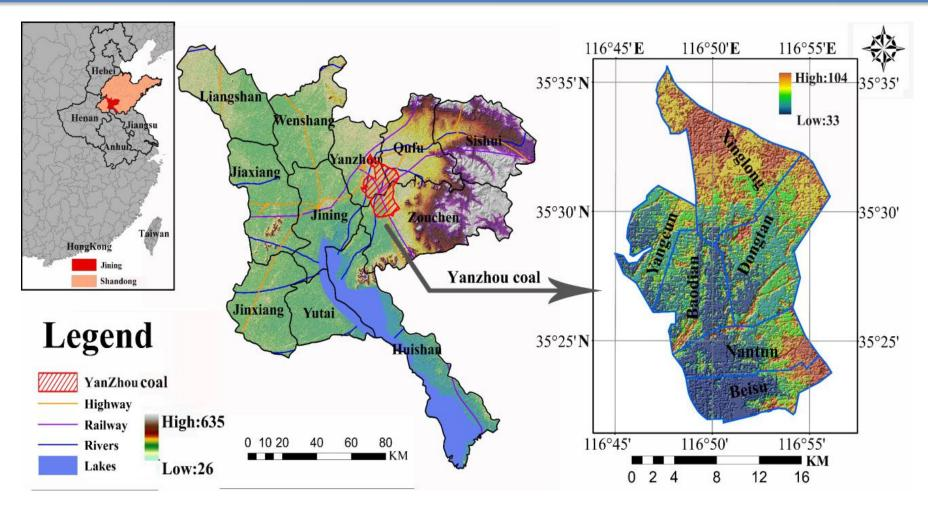


What's next for reclamation? ASMR Joint Conference April 9-13, 2017, Morgantown, WV



## Transition of Subsidence wetland





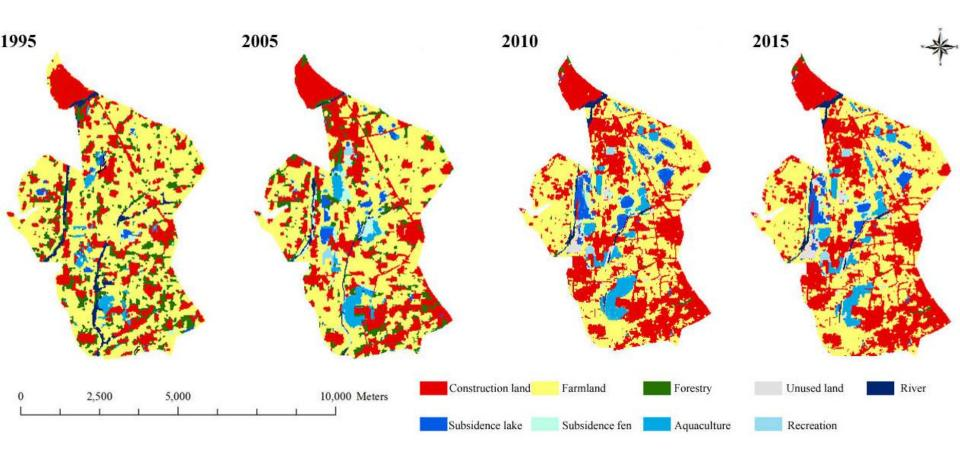




## Land use and wetland types



Land use and wetland types in 1995, 2005, 2010 and 2015







## Land use and wetland types



### Land use and wetland types in 1995, 2005, 2010 and 2015

Type	1995	2005	2010	2015
Construction land	4662	4771.08	6153.21	9476.6
Farmland	16773.39	16128.54	14742.18	12042.67
Forested land	1896.48	1654.83	945.09	785.12
Unused land	181	187.4	439.75 ↑	385.5 ↓
River	235.24	243.54	228.73↓	211.12↓
Subsidence lake	369.49	507.24	751.25 🕇	484.62↓
Subsidence fen	156.86	439.34	645.61	575.97↓
Recreation	0	135.18	135.18 -	133.66↓
Aquaculture	86.66	293.97	320.12	265.86↓





## Wetland transition in the study areas



2015 1995 Subsidence Subsidence Construction Forested Unused Farmland River Leisure Aquaculture **Total** land lake fen land land Construction land 3700.84 679.13 53.57 88.54 7.14 67.92 54.44 3.53 6.89 4662 Farmland 4963.45 11011.36 93.11 118.57 33.63 191.74 303.83 7.37 50.33 16773.39 Forested land 705.44 227.92 579.34 94.87 16.31 105.75 135.56 5.07 26.22 1896.48 Unused land 55.38 42.07 24.62 24.46 13.31 8.03 1.98 8.22 2.93 181 6.41 River 10.29 18.34 23.87 132.32 17.05 23.07 3.89 0 235.24 Subsidence lake 12.73 31.88 81.61 59.16 37.73 5.59 6.09 34.22 100.48 369.49 Subsidence fen 32.35 3.31 2.32 22.87 5.1 33.67 156.86 34.17 10.55 12.52 0 Leisure 0 0 0 0 0 0 0 0 0 0 Aquaculture 0 0 0 0 0 0 86.66 86.66 0 **Total** 9476.6 12042.67 785.12 385.5 211.12 484.62 575.97 133.66 265.86 9476.6





## Conclusion



- The subsided land logging water is the wetland, which has huge areas in the coal mining areas with high ground water. The subsidence wetland increase consistently in these areas, and this trend will continue in the near future.
- It can be classified as natural process and construction wetland.
- The ecological situation of subsidence wetland should be focused.

  The wetland transition among different types and with other land use is complicated, therefore, its ecological situation vary considerably.
- More restoration and management measures should be taken to enhance the ecological function of the subsidence wetland. Most of the subsidence wetland is under natural succession with spontaneous human interrupt and without restoration and management.



## The 2nd International Symposium on Land Reclamation and Ecological Restoration

## October 20-23, 2017, Holiday Inn Xi'an Big Wild Goose Pagoda Theme: Land Reclamation in Ecological Fragile Areas

#### Host

China Coal Society

China University of Mining and Technology (Beijing)

#### **Organizers**

Committee of Land Reclamation and Ecological Restoration, China Coal Society

Xi'an University of Science and Technology

Chinese Ecological Restoration Network (www.ER-CHINA.com)

#### **Co-Organizers**

International Affiliation of Land Reclamationists

American Society of Mining and Reclamation

International Journal of Mining, Reclamation and Environment

International Journal of Coal Science & Technology

China Industry Alliance of Mine Environment Restoration

# The 2nd International Symposium on Land Reclamation and Ecological Restoration October 20-23, 2017

**Theme: Land Reclamation in Ecological Fragile Areas** 

#### **Honorary Chair:**

Suping Peng, China University of Mining and Technology-Beijing

#### **Chair:**

Zhenqi Hu, China University of Mining and Technology-Beijing


#### **Co-Chair:**

Robert G. Darmody, American Society of Mining and Reclamation, USA W. Lee Daniels, International Affiliation of Land Reclamationists, USA Raj Singhal, International Journal of Mining, Reclamation and Environment, Canada

http://islrer2.er-china.com/index.php?m=content&c=index&a=lists&catid=13

The symposium on land reclamation and ecological rehabilitation is a series of international conference, held every three years. The first symposium was held successfully on 16th - 19th October, 2014 in Beijing, China. Nearly 60 foreign scholars from 15 countries and more than 300 domestic scholars to participate the symposium. The deep discussion and communication of mine restoration and land reclamation in China including legislation and practice, technology and theory and so on, promote the development of the mining area ecological environment and land reclamation.





16-19 October, 2014, Beijing, China

#### Major topics covered by the Conference, but not limited, are as follows:

Mining impact on environment

Monitoring, prediction and assessment of mining impact on land environment

Mining methods and measurements to minimize the land and environment impact

Mining and reclamation policies, regulations and standard

AMD treatment

Soil and landscape reconstruction

Revegetation and biodiversity protection

Subsidence land reclamation and ecological restoration

Surface mined land reclamation and ecological restoration

Solid wastes management, waste dump and tailings pond restoration

Case study

Abandoned mine land reclamation and ecological restoration

Contaminated land remediation

Reclaimed land monitoring and evaluation

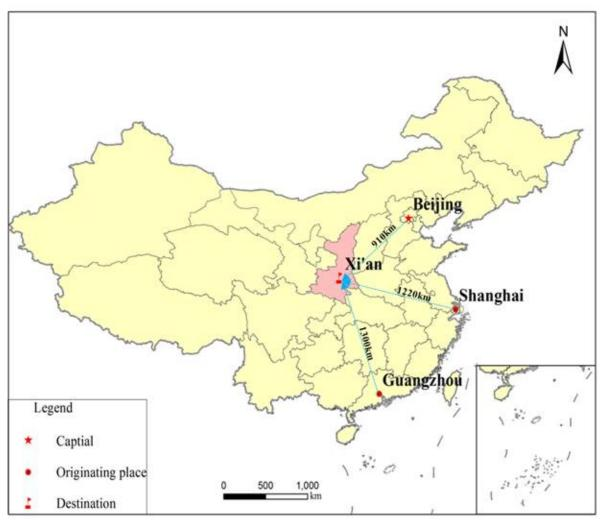
Land reclamation supervision


Products and industrialization

Education, technology transfer and international cooperation of mine land reclamation

"The Belt and Road Initiative" and mine land Restoration

http://islrer2.er-china.com/index.php?m=content&c=index&a=lists&catid=13





Emperor Qin's Terra Cotta Warriors

The famous historic and cultural city

**Interesting places and good food** 





# Thank you!

## Institute of Land Reclamation and Ecological Restoration China University of Mining and Technology

Email: xiaofu0326@163.com

Tel: 86 10-62339045 Fax: 86 10-62339045

Address: D11 Xueyuan Road Haidian District Beijing, P.R. China 100083

